What are these?










They are data identifiers


Data identifier Data set Ordnance Survey Address Base Premium **UPRN** -----MHCLG Domestic / LmkKey Non-Domestic EPC Companies House Persons ETag -With Significant Control **HMLR** Land Title Number ----Registry Titles **GUID HMLR Price Paid** HMLR Land Registry Company Number --Title Owners







Identifiers rarely form accurate one-to-one connections across multiple datasets








There are many common identifiers in use, none are universal and therefore unsuited to wholly and accurately connect multiple data sets to create a unified view









We've created a framework which combines identifiers and gives you the complete picture



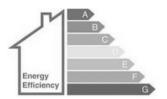


Meet ADDRESSABLE

















*ANY address, location or business data can be connected to our framework.

All these brought together





Why is this useful to your business?








Data wastage is virtually eliminated... saving you time & money








Data is more accurate, allowing better decisions







And with a complete picture, risks are reduced







Interested? Click the link above, let's talk



